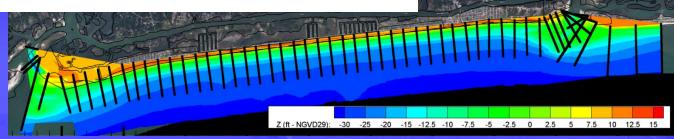


Annual Monitoring Analysis

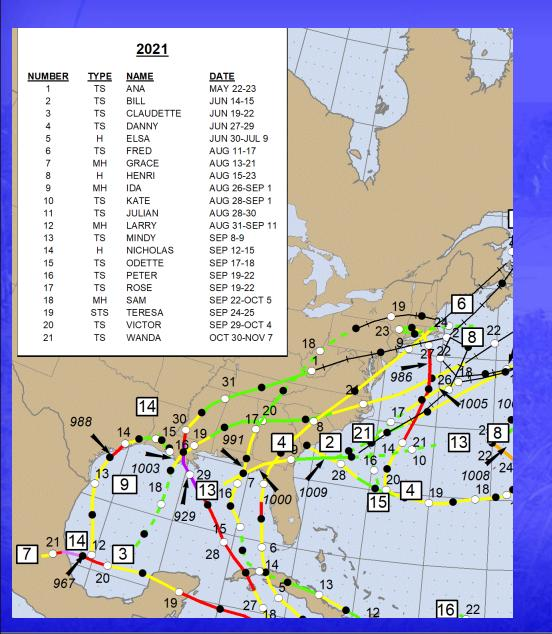


- Volume Change
- Shoreline Change
- Has occurred annually since
 2001
- Nourishment
 Planning &
 FEMA Eligibility



Figure 39. Photographs of the eastern portion of Holden Beach. A. West view (3/86) of eroding shoreline and houses stranded on recreational beach. Note bulkheads, timber groins and vestiges of seawalls that litter the beach. The eastern portion of Holden Beach shoreline near the inlet has been a chronic erosion zone since the late 1970s. B. West view (11/7/97) of same area in "A" retreat of the shoreline, removal of all but one home and a refurbished dune/dike composed of truck hauled sand. C. Aerial photograph of house on beach and peat exposure. Insert depict dike along road. D. Aerial photograph depicting shoreline and chronic erosion zone. Note the homes fronted by bulkheads and remnants of those destroyed.

2021/2022 Hurricane Seasons

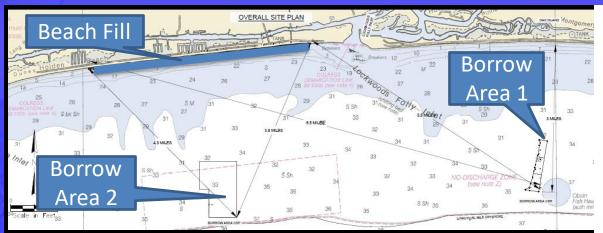


2021: Minor

2022: Ian, Nicole



2022 Nourishment (Jan 7 to April 12)



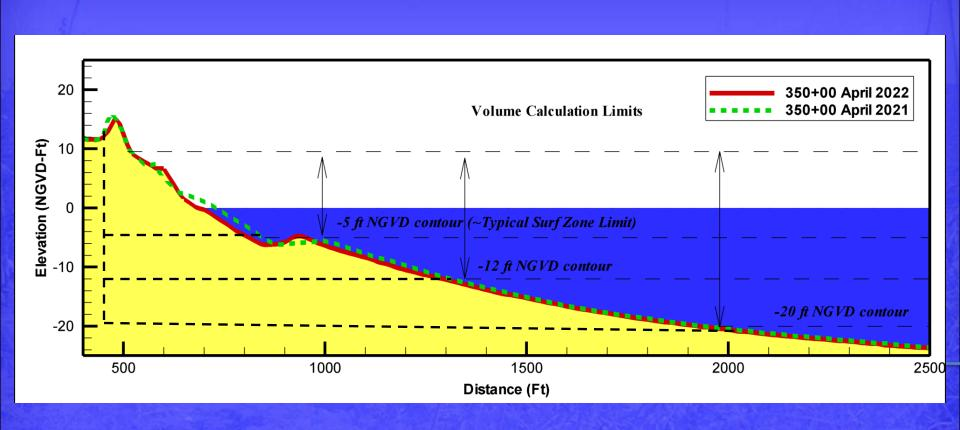






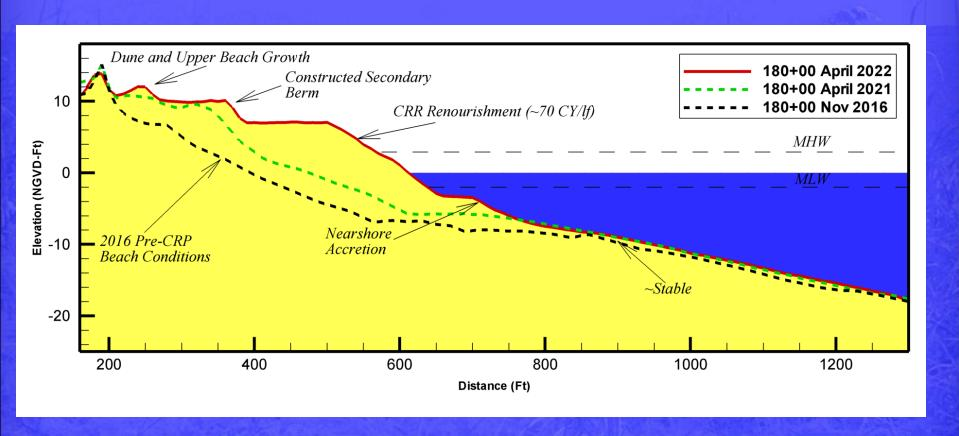


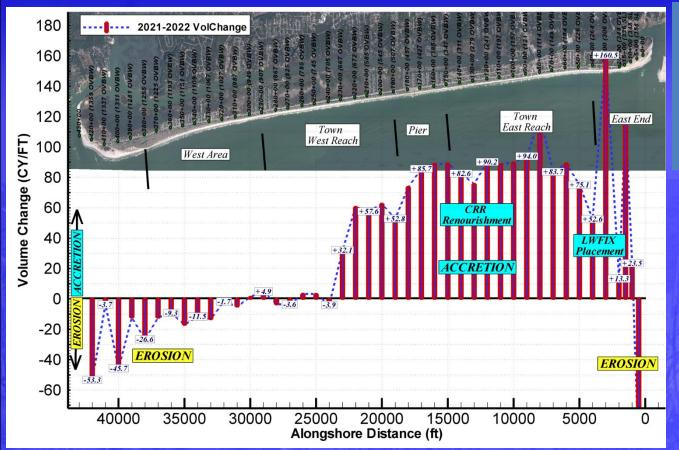
Volume Analysis



Three Volume Calcs. From Dune to -5 ft, -12 ft and -20 ft

Cumulative Effect of 2017 and 2022 Nourishments



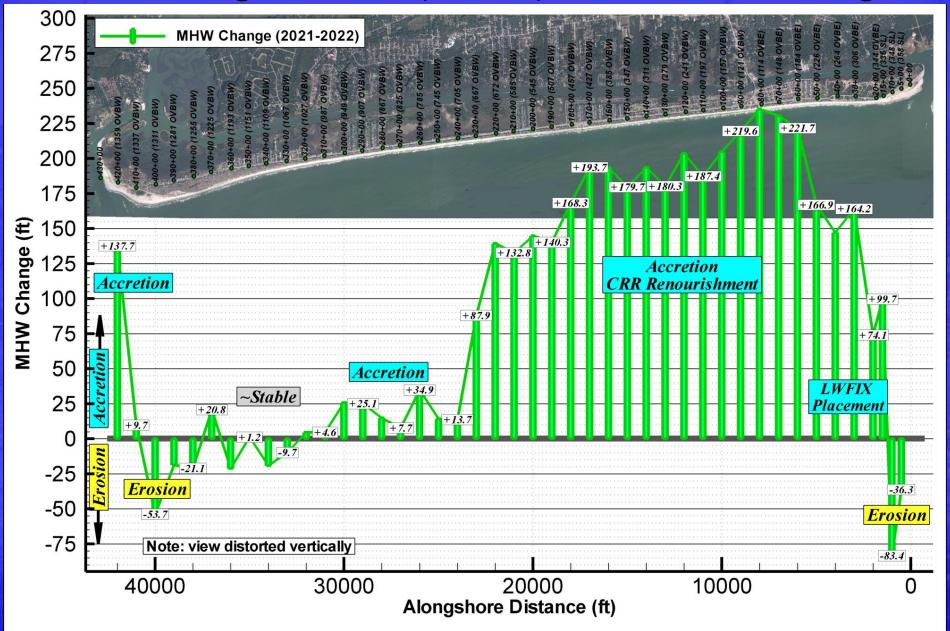


*Positive values represent accretion/gains a

Volume Change (to -12 ft)

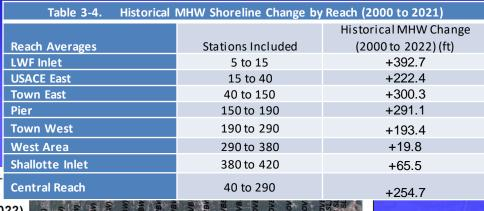
Reach Averages	Stations Included	Total Volume Change (cy) (Dune to -12 ft NGVD)	Dry Beach/Surf Zone Volume Chane (cy) (Dune to -5 ft)	Surf Zone/Depth-of-Closure Volume Change (cy) (-5 ft to -12 ft NGVD)
LWF Inlet	5 to 15	+15,000	+21,000	-6,000
USACE East	15 to 40	+227,000	+149,000	+78,000
Town East	40 to 150	+958,000	+852,000	+106,000
Pier	150 to 190	+319,000	+293,000	+26,000
Town West	190 to 290	+237,000	+233,000	+4,000
West Area	290 to 380	-80,000	-16,000	-64,000
Shallotte Inlet	380 to 420	-102,000	-5,000	-97,000
	TOTAL	+1,574,000	+1,527,000	+47,000
Central Reach	40 to 290	+1,514,000	+1,378,000	+136,000

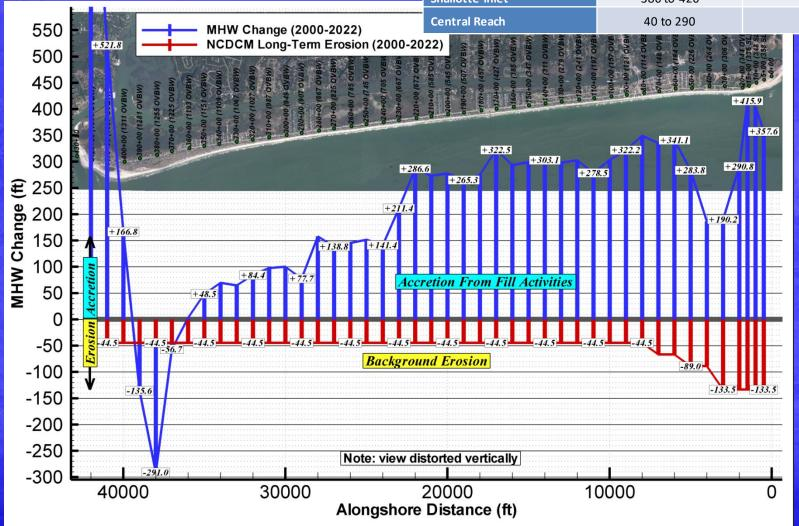
Mean High Water (MHW) Shoreline Change



2000 to 2022

Beach much healthier now





ONGOING HB
BEACH MANAGEMENT
ACTIVITIES





- Corps 50-yr Study
- FEMA Coordination
- LWFIX & Bend-Widener
- LWF Outer Channel Dredging/Navigation
- West End Analysis

